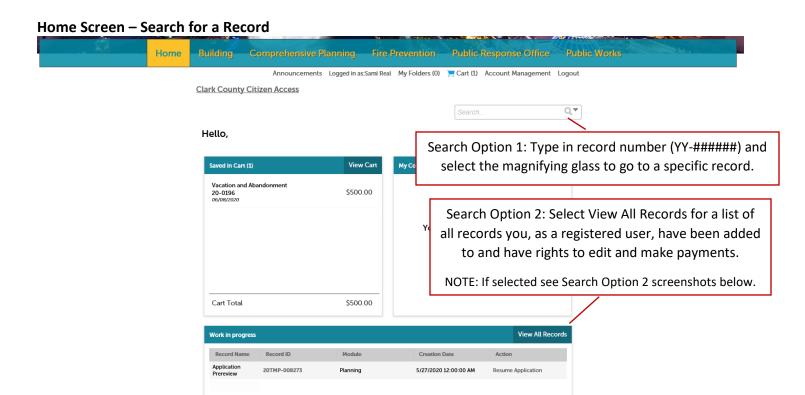
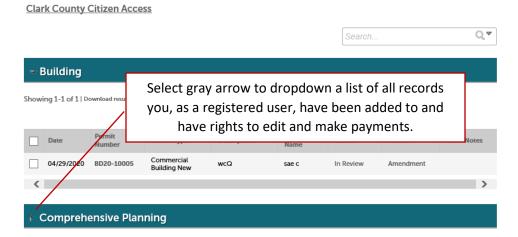
Department of Comprehensive Planning

Application Pre-review Screenshots – Upload/Delete Documents



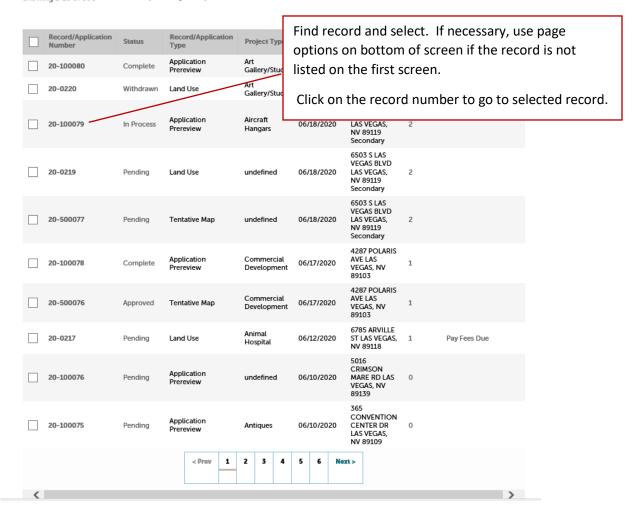
Search Option 2; Screenshot 1 of 2:



Search Option 2; Screenshot 2 of 2:

Comprehensive Planning

Showing 1-10 of 60 | Download results | Add to My Folder | Add to cart



Record Screen - Upload/Delete Attachments (Documents)



Uploading Attachments (Documents)

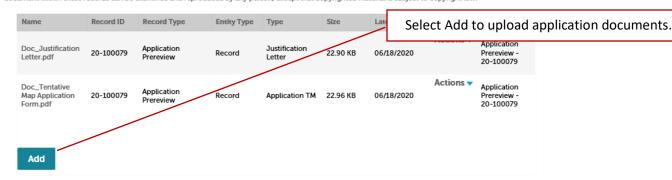
Attachments

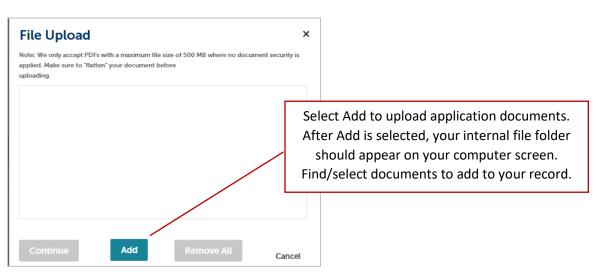
Upload all application documents here in accordance with the following.

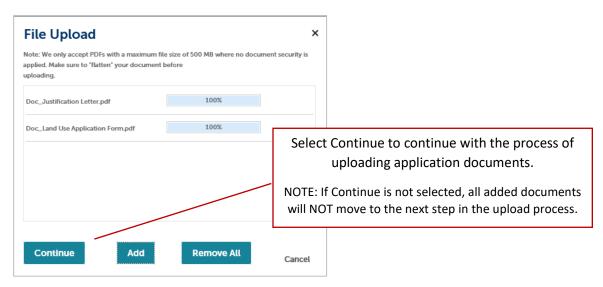
- Only PDFs will be accepted with a maximum file size of 500 MB. Make sure no document security is applied and please "flatten" your document before uploading.
- Each uploaded document requires a Document Category.
- Document Categories align with application submittal requirements.
- Uploaded documents must be 1 PDF file per Document Category. Multiple PDFs of the same Document Category will not be accepted.

Please read and abide by these guidelines to avoid delays in the processing of your request.

ADVISORY: All records submitted with any land use or subdivision application, or at any hearing for the same, shall become a part of the records of the Board or Commission and be maintained in accordance with the provisions of Chapter239 (Public Records) of the Nevada Revised Statutes. Any document within these records can be examined and reproduced by any person, except that copyrighted material is subject to copyright law.







Attachments

Save

Add

Remove All

Upload all application documents here in accordance with the following

- Only PDFs will be accepted with a maximum file size of 500 MB. Make sure no document security is applied and please "flatten" your document before uploading.
- Each uploaded document requires a Document Category.
- Document Categories align with application submittal requirements.
- Uploaded documents must be 1 PDF file per Document Category. Multiple PDFs of the same Document Category will not be accepted.

ADVISORY: All records submitted with any land use or subdivision application, or at any hearing for th or Commission and be maintained in accordance with the provisions of Chapter239 (Public Records) document within these records can be examined and reproduced by any person, except that copyright

Select the Type of Document Category from the dropdown list for each uploaded document.

See Type of Document Categories on next page.

Record ID Record Type Entity Type Type Doc_Justification 20-100079 Application Prereview Justificatio Record 22.90 Letter.pdf Application Prereview 20-100079 Application TM 22.96 KB Map Application Record Form.pdf *Type: --Select-File: Doc. Site Plans.pdf 100% Description:

Enter a Description to provide more detail or information about the uploaded document.

NOTE: This is not a required field.

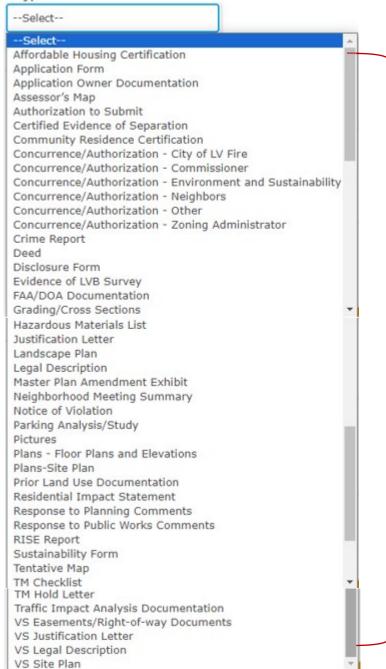
Remove

Select Remove to remove the File from the record if the document was added in error.

NOTE: Remove option is available for each added File.

Type of Document Categories

* Type:



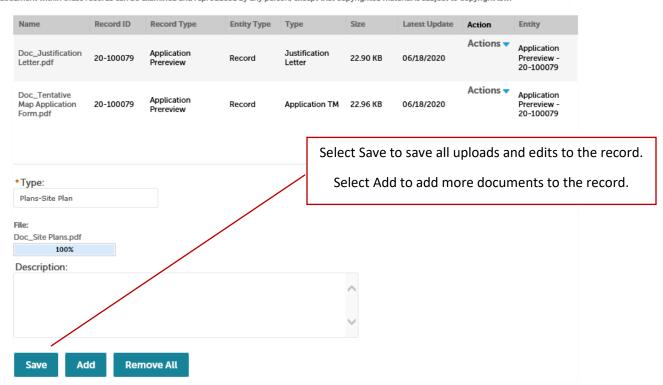
Document Categories align with submittal requirements. See **Document Helpful Tips** for a table of application requirements and related Document Categories.

Attachments

Upload all application documents here in accordance with the following.

- Only PDFs will be accepted with a maximum file size of 500 MB. Make sure no document security is applied and please "flatten" your document before uploading
- Each uploaded document requires a Document Category.
- Document Categories align with application submittal requirements.
- Uploaded documents must be 1 PDF file per Document Category. Multiple PDFs of the same Document Category will not be accepted.

ADVISORY: All records submitted with any land use or subdivision application, or at any hearing for the same, shall become a part of the records of the Board or Commission and be maintained in accordance with the provisions of Chapter239 (Public Records) of the Nevada Revised Statutes. Any document within these records can be examined and reproduced by any person, except that copyrighted material is subject to copyright law.



After Save is selected and all requested uploads/deletions are made to the record, the staff will automatically be notified the initial APR documents have been uploaded.

NOTE: Staff do <u>not</u> receive automated notifications that documents have been uploaded/deleted after the initial APR documents are uploaded. You must communicate directly with staff that any and all uploads/deletions are complete and ready for review. Emails must be sent to your assigned planner(s) and pwlanduse@clarkcountynv.gov. For a complete listing of planners and their email, please visit our Contact Us webpage.

Deleting Attachments (Documents)

Attachments

Upload all application documents here in accordance with the following.

- Only PDFs will be accepted with a maximum file size of 500 MB. Make sure no document security is appl

- Each uploaded document requires a Document Category.

- Document Categories align with application submittal requirements.

Select Actions for a list of options.

See **Document Helpful Tips** for more information on options.

- Uploaded documents must be 1 PDF file per Document Category. Multiple PDFs of the same Document Category will not be accepted.

ADVISORY: All records submitted with any land use or subdivision application, or at any hearing for the same, shall become a part of the records of the Board or Commission and be maintained in accordance with the provisions of Chapter239 (Public Records) of the Nevada Revised Statutes. Any document within these records can be examined and reproduced by any person, except that copyrighted material is subject to copyright law.

Name	Record ID	Record Type	Entity Type	Туре	Size	Latest Update	Action	Entity
Doc_Justification Letter.pdf	20-100079	Application Prereview	Record	Justification Letter	22.90 KB	06/18/2020	Actions -	Application Prereview -
						View Delet	Details e	20-100079
Doc_Tentative Map Application Form.pdf	20-100079	Application Prereview	Record	Application TM	22.96 KB	06/18/20		Application Prereview - 20-100079
Doc_Site Plans.pdf	20-100079	Application Prereview	Record	Plans-Site Plan	22.89 KB	09/02/2020	Actions 🔻	Application Prereview - 20-100079
		Select Delete to delete document and confirm delete to						

officially remove document from record attachments.

Add

Attachments

Upload all application documents here in accordance with the following.

- Only PDFs will be accepted with a maximum file size of 500 MB. Make sure no document security is applied and please "flatten" your document before uploading.
- Each uploaded document requires a Document Category.
- Document Categories align with application submittal requirements
- Uploaded documents must be 1 PDF file per Document Category. Multiple PDFs of the same Document Category will not be accepted.

ADVISORY: All records submitted with any land use or subdivision application, or at any hearing for the same, shall become a part of the records of the Board or Commission and be maintained in accordance with the provisions of Chapter239 (Public Records) of the Nevada Revised Statutes. Any document within these records can be examined and reproduced by any person, except that copyrighted material is subject to copyright law.

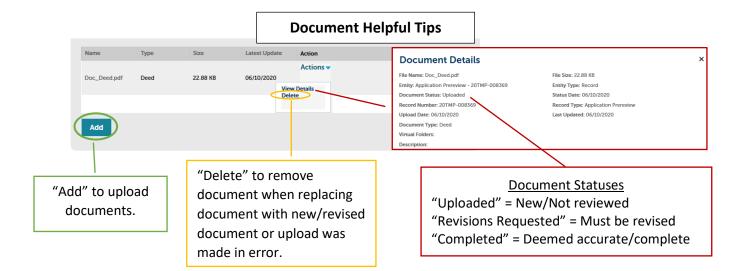
Attachment removed successfully.

Name	Record ID	Record Type	Entity Type	Туре	Size	Latest Update	Action	Entity
Doc_Justification Letter.pdf	20-100079	Application Prereview	Record	Justification Letter	22.90 KB	06/18/2020	Actions -	Application Prereview - 20-100079
Doc_Site Plans.pdf	20-100079	Application Prereview	Record	Plans-Site Plan	22.89 KB	09/02/2020	Actions -	Application Prereview - 20-100079

Add

After Delete is complete and all requested uploads/deletions are made to the record, communicate directly to staff in accordance with the instructions previously provided.

NOTE: Staff do not receive automated notifications that documents have been deleted. You must communicate directly with staff that any and all uploads/deletions are complete and ready for review. Emails must be sent to your assigned planner(s) and pwlanduse@clarkcountynv.gov. For a complete listing of planners and their email, please visit our Contact Us webpage.



	Application Requirement	Accela Document Category			
	Application Form	Application Form			
	Application Owner Documentation	Application Owner Documentation			
	Authorization to Submit	Authorization to Submit			
	Disclosure Form	Disclosure Form			
	Assessor's Map	Assessor's Map			
	Deed	Deed			
	Legal Description	Legal Description			
	Justification Letter	Justification Letter			
	Master Plan Amendment Exhibit	Master Plan Amendment Exhibit			
	Site Plans	Plans-Site Plan			
	Plans - Floor Plans/Elevations	Plans - Floor Plans/Elevations			
	Landscape Plans	Landscape Plan			
	Tentative Map	Tentative Map			
	TM Hold Letter	TM Hold Letter			
	TM Checklist	TM Checklist			
>	Grading Plans/Cross Sections	Grading/Cross Sections			
ē	Hazardous Materials List	Hazardous Materials List			
Application Pre-review	FAA/DOA Documentation	FAA/DOA Documentation			
	Las Vegas Blvd Record of Survey	Evidence of LVB Survey			
	Residential Impact Statement	Residential Impact Statement			
<u>~</u>	Certified Evidence of Separation	Certified Evidence of Separation			
<u>_</u>	Certification of Community Residence Use	Community Residence Certification			
.≘	Traffic Impact Analysis	Traffic Impact Analysis Documentation			
<u>7</u>	Parking Analysis/Study	Parking Analysis/Study			
≗	RISE Report	RISE Report			
င္က	Prior Land Use Documentation (Previous NOFA/NOAD, Agenda Sheet, Research, etc)	Prior Land Use Documentation			
¥	Affordable Housing Certification	Affordable Housing Certification			
	Neighborhood Meeting Summary	Neighborhood Meeting Summary			
	Notice of Violation	Notice of Violation			
	Pictures	Pictures			
	Response to Public Works Comments	Response to Public Works Comments			
	Response to Planning Comments	Response to Planning Comments			
	Concurrence County Commissioner	Concurrence/Authorization - Commissioner			
	Concurrence Zoning Administrator	Concurrence/Authorization - Zoning Administrator			
	Concurrence City of LV Fire Alarm Office	Concurrence/Authorization - City of LV Fire			
	Concurrence Neighbors	Concurrence/Authorization - Neighbors			
	Concurrence Other	Concurrence/Authorization - Other			
	Concurrence Department of Environment and Sustainability	Concurrence/Authorization - Environment/Sustainability			
	Cannabis Crime Report	Crime Report			
	Cannabis State Approval	Concurrence/Authorization - Other			
	Vacation Site Plan	VS Site Plan			
	Easement/Right-of-way Documents	VS Easements/Right-of-way Documents			
	Vacation Justification Letter	VS Justification Letter			
	Vacation Legal Description	VS Legal Description			
	Sustainability Form	Sustainability Form			